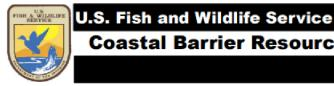
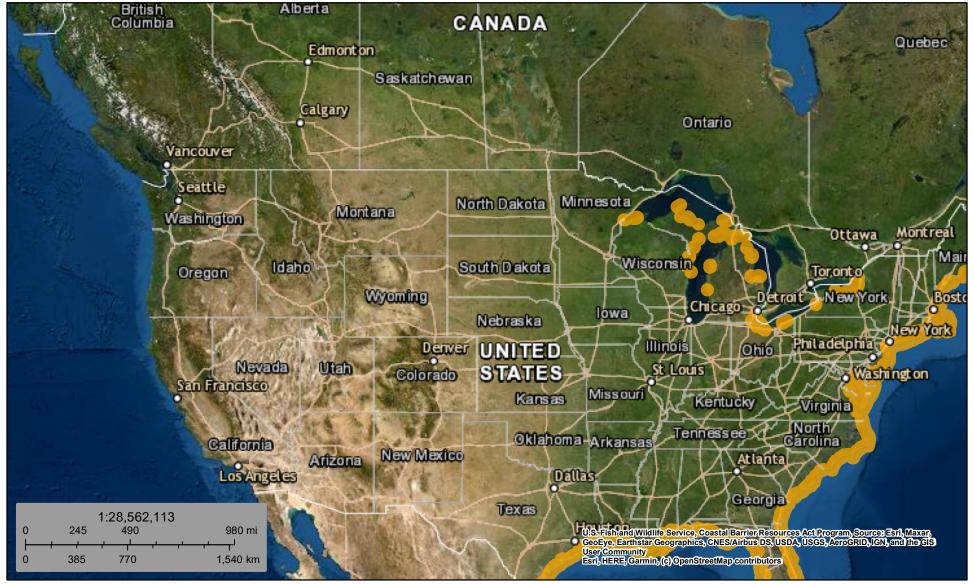
Appendix D

Coastal Barrier Resource System



Coastal Barrier Resources System

Highland Manor Coastal Barrier R



January 13, 2021

CBRS Units

This map is for general reference only. The Coastal Barrier Resources System (CBRS) boundaries depicted on this map are representations of the controlling CBRS boundaries, which are shown on the official maps, accessible at https://www.fws.gov/cbra/maps/index.html. All CBRS related data should be used in accordance with the layer metadata found on the CBRS Mapper website.

The CBRS Buffer Zone represents the area immediately adjacent to the CBRS boundary where users are advised to contact the Service for an official determination (http://www.fws.gov/cbra/Determinations.html) as to whether the property or project site is located "in" or "out" of the

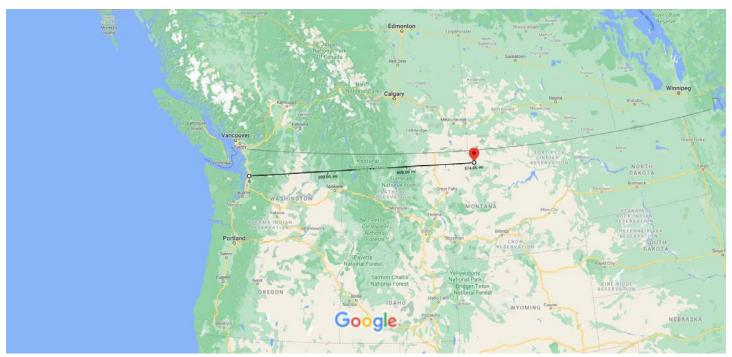
CBRS Units normally extend seaward out to the 20- or 30-foot bathymetric contour (depending on the location of the unit). The true seaward extent of the units is not shown in the CBRS mapper.

1325 Jefferson Ave - Google Maps

Google Maps

1325 Jefferson Ave

Highland Manor Distance to Coast



Map data ©2020 Google, INEGI 100 mi ⊾



1325 Jefferson Ave

Havre, MT 59501











Directions

Nearby

Send to your phone

Share

G8Q3+FW Havre, Montana

1325 Jefferson Ave - Google Maps

Photos

Measure distance

Total distance: 574.06 mi (923.87 km)